

PRODUCT CATALOGUE &



JEPPESEN.
A BOEING COMPANY


Europe, Africa, Middle East, Russia

WHY C-MAP BY JEPPESEN?



C-MAP by Jeppesen navigation data - trusted by millions of mariners

Over the past 30 years, more than one million navigators around the world have put their trust in C-MAP electronic charts. C-MAP by Jeppesen vector-based charts offer unrivaled navigation detail, and work with many premier brands of chartplotters and PC-based navigation software. Our exclusive navigation features and value-added data make C-MAP by Jeppesen solutions indispensable.



C-MAP BY JEPPESEN CHARTS

Charts for chartplotters

C-MAP MAX-N

New C-MAP MAX-N cartography gives Lowrance, Simrad, and B&G customers access to C-MAP by Jeppesen's extensive worldwide portfolio, and all the necessary chart data to enjoy any boating adventure, anywhere in the world. See pages 14-15 for details.

C-MAP 4D

The evolution of navigation solutions. C-MAP 4D adapts to your boating needs. The only digital chart that offers advanced features and lets you add data and services, as they become available. See page 16 for details.

C-MAP MAX

The ultimate navigator. With MAX, you will enjoy exclusive features combined with continually updated navigation data. See page 17 for details.

C-MAP NT+

The standard that ushered in contemporary digital charting. One of the most reliable chart options for boaters worldwide, NT+ charts continue to deliver exceptional quality and value to navigators worldwide.

MM3D

Exclusively for Furuno NavNet 3D and TimeZero® software. See page 18 for details.

Charts for PC navigation systems & mobile devices

MAX Pro

Designed for PC navigation systems, MAX Pro, gives you C-MAP by Jeppesen navigation data plus plenty of other useful features. For coverage areas, see our MAX Pro catalog or visit jeppesen.com/lightmarine.

MAX/PC and NT+/PC

Specifically for PC-based software. You will get the same navigation data and features as MAX and NT+ solutions, but you can use it on your PC.

Plan2Nav

The free app for your mobile devices that brings your C-MAP by Jeppesen charts to life. See page 19 for details.


Services

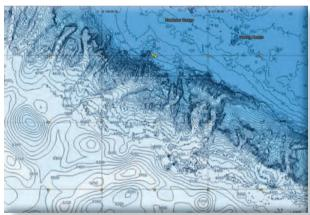
C-Weather data. See page 5 for details Customer Support. See page 47 for details Club Jeppesen. See page 7 for details.



High-Res Bathy Charts

You can see sharper contours for both coastal and off-shore locations, giving you a detailed and accurate depiction of the underwater landscape.





Our high-res bathymetric charts include depths and contours that are more visible than those of standard nautical charts. They give you a much clearer picture of the world below the water in order to make fishing more accurate and diving more fun. The C-MAP by Jeppesen bathymetric charts must be purchased separately and are compatible with chartplotters that use either NT+ or MAX.

C-Marina Port Database

Contains details on more marinas than other charts on the market. Displays harbour hours, harbour master contact information, nearby lodging and restaurants, VHF call-in details, photos and more.

PC-Planner

Save time by planning your voyage on your PC.

With PC-Planner, you can view your C-MAP by Jeppesen NT+ or MAX charts on your computer, and:

- Create and edit routes, waypoints and marks, and measure distances and bearings;
- After you plan your route, transfer it to your user card to use in your chartplanner;
- View embedded photos and detailed marina drawings and services;
- See dynamic NavAids and check tide and current predictions; and
- Check five-day forecasts with our free online weather service.



- Windows 95/98/2000/ME/XP/
- Vista/Windows 7

- 8 MB RAM (32 MB for 2000, ME and XP)
- · 4 MB available disk space
- VGA Display
- . One available USB port

C-Weather

Get worldwide weather forecasts on demand for free.

Use PC-Planner to overlay weather forecasts on your MAX charts and get five-day forecasts, updated every six hours, as well as:

- · Wave direction and height;
- · Wind direction and speed; and
- Ground temperature, humidity, and visibility in miles.

Finished planning and ready to navigate? Just transfer weather forecasts to your user card, and load them to your onboard chartplotter, for viewing on your C-MAP by Jeppesen charts.





C-Weather software PC minimum requirements

- Windows 95/98/ME/2000/XP/
- Vista/Windows 7
- 16MB RAM

- . 50MB free hard disk space
- Video resolution of 800 x 600 or higher
- · Video colors: 65536

- (high-color, 16bits)
- USD 2.0 port





Why update your charts?

We update our charts every day with new information that comes from several official sources. You can rest assured that our charts give you the most accurate data available. In addition to changes in navigational information, our charts also cover updates to:

- Buoys, beacons, and lights;
- Shoreline areas and shallow water depths:
- Channels, commercial shipping lanes, and restricted or dangerous areas;
- Marina facilities:
- Port services; and
- Photos and more.







Check our online catalogue or contact any Jeppesen office or your local Jeppesen dealer. You can even have us notify you, when the new version of your chart comes out, and get safety alerts for your area. www.jeppesen.com/lightmarine



Club Jeppesen offers updates, discounts, and promotions on Jeppesen products!

Navigating with updated charts helps you avoid costly accidents and provides peace of mind, so you can enjoy time on the water.

Join Club Jeppesen and you will be entitled to:

- Update your C-MAP by Jeppesen chart at a special discount, and get further benefits after the purchase of the first chart update;
- Free shipping;
- Special discount on the purchase of C-Map by Jeppesen products; and
- Free admission tickets to the main European Boat Shows (London, Dusseldorf, Oslo, Southampton, Genoa).



To learn more about Club Jeppesen, visit our website: Jeppesen.com/marine/ClubUK

CARTOGRAPHY FEATURES Pointe De La Quisse Pointe De Grau De Nao Cap Ferret.

139				ED-Anto D	Alabarania		**		
	C-MAP MAX-N Local, Wide	Local	AP 4D , Wide 4D MAX	C-MAP MAX Local, Wide, MegaWide	C-MAP NT+ Local, Wide	Plan2Nav Wide	MAX Pro Wide, MegaWide	MM3D Wide, MegaWide	
3D views		•					•	•*	
Satellite images + 2D and 3D overlay		•					•	•*	
Raster charts + 2D and 3D overlay		•						•*	
Easy Routing		•							
Official, up-to-date chart sources	•	•	•	•	•	•	•	•	
Base cartography – all scale ranges	•	•	•	•	•	•	•		
Simple harbor info	•	•	•	•	•	•	•	•	
Tidal heights	•	•	•	•	•	•	•		
Tidal flows		•	•	•		•	•		
Animated tidal arrows	•	•	•	•			•		
Ocean currents	•	•	•	•		•	•		
Guardian Alarm	•	•	•	•			•		
Detailed harbor charts	•	•	•	•	•	•	•	•	
C-Marina Port Database	•	•	•	•	•	•	•		
California MPAs		•	•	•	•	•	•	•	
Major roads		•	•	•		•	•		
Detailed roads		•	•	•		•	•		
Aerial photos		•	•	•		•	•		
Land elevations	•	•	•	•		•	•		
NavAids	•	•	•	•	•	•	•	•	
Multi-language	•	•	•	•		•	•		
Perspective (bird's eye) view	•	•	•	•		•	•		
TrueType font	•	•	•	•		•	•	•	
Depth contours	•	•	•	•	•	•	•	•	
MegaWide coverage				•		•	•	•	
PC-Planner-compatible				•	•				
Weather		•		•	•	•	•		
Real-time updates							•		
Ability to unlock/add new data on an existing chart		•	•						
Light Sectors	•	•	•	•	•	•	•		
* Included as part of ManMadia Data (not Januara	n dota)								

^{*} Included as part of MapMedia Data (not Jeppesen data).



	Micro SD & adapter	SD-Card, Micro SD & adapter	SD-Card, C-Card Micro SD & adapter DVD	FP-Card, C-Card, DVD	DVD	Download	Internal database
C-MAP MAX-N	•						
C-MAP 4D		•					
C-MAP MAX			•*				
C-MAP NT+				•*			
Plan2Nav						•	
MAX Pro					•		
MM3D							•

* PC minimum software requirements

Windows 2000/XP32/XP64/Vista32/ Vista64/Windows 7 32 bit/

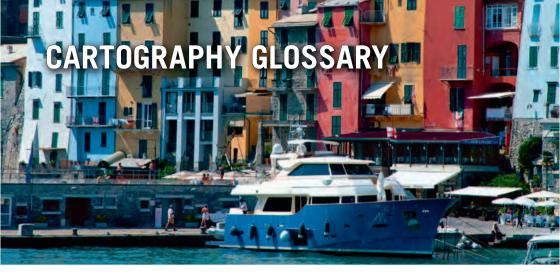
Windows 7 64 bit Pentium II or faster processor 128 MB RAM

50 MB available disk space

Video resolution: 800x600 or higher Video colors: True-color, 32-bits

DVD ROM Drive

Internet Explorer 5.0 or higher





Easy Routing – By entering start and end points along
with specific boat parameters, you may automatically
receive waypoints of the shortest route. Easy Routing
highlights potential hazards and displays varying
levels of alerts for each segment of the route; allowing
you to manually adjust the route.



3-dimensional chart view — The world has three dimensions. When you add the fourth dimension of Time — meaning consistent and periodic updates — you combine the most detailed 3D height and depth worldwide database with a continuous update process. This gives you a personalized navigation experience with up-to-date data for safe navigation.



Satellite Images with 2D and 3D overlay — C-MAP
 4D includes a navigational perspective with high-resolution coastal imagery, overlaid on the most accurate and up-to-date vector data, plus thousands of extraordinary photos of the most popular marinas and areas of interest.



 Raster charts with 2D and 3D overlay — With raster charts, you have an additional reference source for navigational awareness. Get "at-a-glance" information using the nautical paper charts overlaid on the multidimensional shaded relief to have a new visual experience.



Guardian Alarm — When activated, Guardian Alarm
performs an automatic forward-scanning check for
obstacles. Use the feature as an added backup to
alert you should you head toward a potentially harmful
object.



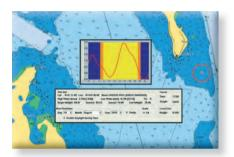
 High resolution bathymetric charts Include depths and contours that are sharper than those in standard nautical charts. They give you a much clearer picture of the world below water, in order to make fishing more accurate and diving more fun.



- Dynamic NavAids Detailed information on navigational aids, including name, color, information on frequency, range of the light, etc.
- Detailed harbor charts Docking in an unfamiliar port is no problem, when you have precise layouts of thousands of marinas, including slip spaces, restricted areas, and other valuable navigation information.



- Route-check An extension of Guardian Alarm, which helps to keep you safe, by indicating obstacles along segments between waypoints.
- C-Marina Port Database Contains details of more marinas than any other chart on the market. Displays harbour hours, harbour master contact information, nearby lodging and restaurants, VHF call-in details, photos and more.



 Dynamic tides and currents – Predict the time, level, direction, and strength of currents and tides.



• **Perspective view** — For a bird's-eye view of your navigation area, tilt the chart to a 45-degree angle.



Points of interest (POIs) and road mapping —
 Whether you are looking for a restaurant or a museum,
 you can find it in our extensive database of local
 services and cultural highlights.



 Multi-language capability — All C-MAP by Jeppesen charts may be displayed in both English and in the local language of each region. More than 140 languages are available.



 Photos and diagrams — High-definition photos of ports, marinas, and significant navigational marks will help you to familiarize yourself with new destinations and passages.



Depths and land elevation – You will see not only
the usual depth information, but the colours make it
easy to distinguish different water depths and land
elevations—deeper water looks like deeper water and
higher land looks like higher land. You can easily see
preferred nooks and crannies along the bottom for
fishing, or landmarks that identify your location along
the coastline.



 Compatible with PC-Planner —So that you may plan a route and save it to your user card for use in your chartplotter (see page 5 for details).



C-MAP MAX-N cartography gives Lowrance, Simrad, and B&G customers access to C-MAP by Jeppesen's extensive worldwide portfolio, and all the necessary chart data to enjoy any boating adventure, anywhere in the world.

MAX-N BDS

MAX-N BDS is a Bundled Data Service, included in-box with the purchase of new Lowrance, Simrad, and B&G compatible chartplotters, which offers coastal coverage for the following three regions: Americas, Europe, and ROW (Rest Of the World). Boaters can easily upgrade to MAX-N Wide through authorized Jeppesen Dealers, Jeppesen direct, and InsightStore.Navico.com.

MAX-N Wide & Local

MAX-N is also available as WIDE and LOCAL charts featuring upto-date data from official sources with detailed presentation of Depth Areas and Contours, Spot Soundings, NavAids, Light Sectors, Wreck/Obstructions, Anchorage Areas, Small Craft Facilities and more.







MAX-N FEATURES	BDS	LOCAL & WIDE
Harbor / Approach Details		V
Light Sectors		✓
Inland Rivers		~
Anchorage Areas / Prohibited Anchorages	~	✓
Boundaries (fairways, channels, dredged areas, swept areas)	V	~
Bridges, overhead pipelines and cables with horizontal and vertical clearances	~	~
Depth Areas	~	✓
Depth Contours	~	✓
Indication and details of all aids to navigation	~	~
International and National Boundaries	~	✓
Official up-to-date chart sources	V	✓
Restricted, Caution, Fishing and Prohibited areas as depicted on charts	~	✓
Rocks	V	~
Spot Soundings	~	~
Submarine Cables and Pipelines	✓	✓
Wrecks, obstructions, offshore platforms, breakwaters, etc.	✓	✓
Detailed Marina Port Plans	V	V

Check model compatibility on our website: www.jeppesen.com/lightmarine





Make the most of your boating!

With C-MAP 4D, you have state-of-the-art customizable charts at your fingertips, with plenty of extras that enhance safety and fun:

- More and more data We're always adding to our charts, including more navaids, marina charts, and bridge diagrams;
- More accurate Larger than that of most of the other chart providers:
- More coverage Larger than many of the other chart providers;
- More unique features High-res imagea with zoom capability, and digital raster charts, to our Easy Routing
 and multi-language charts, C-MAP 4D has several options you can't find anywhere else; and
- More Value Added Data Additional enhancements tailored to your boating passion.

• NavAids • Guardian Alarm • Route-check • Detailed harbor charts • C-Marina Port Database • Multi-language capability • Dynamic tides and currents • Photos and diagrams • Depths and land elevation • Perspective view

Full 4D Content

- Easy Routing
- 3D Chart View
- Satellite images with 2D and 3D overlay
- Raster charts with 2D and 3D overlay
- Guardian Alarm

Value Added Data

High resolution bathymetric charts with depths and contours that are sharper than those of standard nautical charts.

C-MAP 4D offers two data segments, each with a different focus. C-MAP 4D, the card that lets you have it all.



Bring your electronic charts to life with MAX, the ultimate navigator, and make cruising, sailing, and fishing easier, safer, and more fun. You will benefit from the most accurate chart detail, versatile features, and a wealth of important data:





- Dynamic NavAids
- Guardian Alarm
- Route-check
- Detailed harbor charts
- C-Marina Port Database
- Multi-language capability
- Dynamic tides and currents
- Photos and diagrams
- Depths and land elevation
- Perspective view
- Points of interest (POIs) and road mapping
- Compatible with PC-Planner




MM3D charts are available exclusively for Furuno NavNet 3D and TimeZero software through C-MAP by Jeppesen or authorised C-MAP by Jeppesen dealers.

Here are some of the advantages our MM3D charts offer over NOAA ENC:

- · better-defined shoal areas;
- · better-defined coastal port areas;
- more detail of dangerous reef and intertidal areas;
- additional navigational aids;

- · crisper depictions of dangerous rock and rip areas;
- · clearly marked anchorage areas; and
- · charted center navigation line.

FREE LOADED UNLOCKED DATA



To view our coverage areas, go to www.mapmedia.com/charts-catalog.html



Plan2Nay is an exclusive free App available for Apple and Android mobile devices, that includes an outstanding worldwide background chart, so you can start planning your journey right away. Enjoy planning your cruise, setting routes, looking for marinas and showing your friends the latest tracks from your last trip. Plan2Nav allows you:

- To view charts in perspective mode:
- To enable the GPS to view:
 - · Speed Over Ground (SOG):
 - · Course Over Ground (COG):
 - · Estimated Time of Arrival (ETA): and
 - · Time To Go (TTG).
- To download the free weather and see a five-day forecast overlaid on the chart:
- To have a fully rotating visualization: North-up, Course-up; and
- To view distance Unit, Clock and Compass.

After discovering the base map, upgrade your experience, and add navigation detail, by purchasing a C-MAP by Jeppesen full detailed coverage area.

By upgrading to the full chart data, you will be entitled to the following:

- NavAids:
- Detailed harbor charts:
- C-Marina port database;
- Dynamic tides and currents;
- · Photos and diagrams; and
- Depth and land elevations.





If you have an Android device, Plan2Nav supports ActiveCaptain, a leading source of critical cruising data and boating knowledge provided by a worldwide community of navigators.



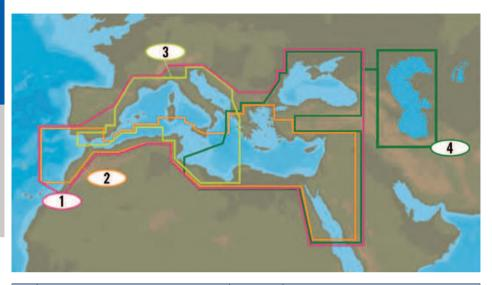




COVERAGE

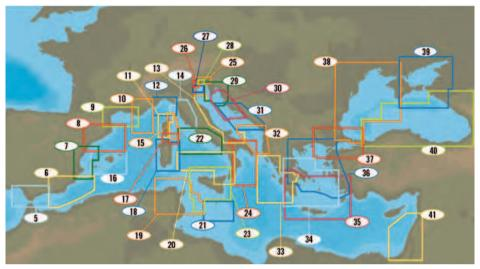


Mediterranean and Black Sea



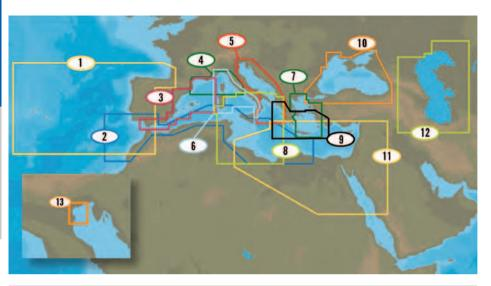
NR	TITLE	PRICE		CO	DES	
NK	IIILE	CLASS	MAX-N	4D	MAX	NT+
1	Mediterranean and Black Sea	MEGAWIDE			EM-M917*	
2	South Mediterranean Sea and Aegean Sea	WIDE	EM-N112	EM-D112	EM-M112	
3	South-West European Coasts	WIDE	EM-N076	EM-D076	EM-M976*	
4	East Mediterranean, Black Caspian Seas	WIDE	EM-N111	EM-D111	EM-M111	
	in the opposite page					
5	Gibraltar	LOCAL	EM-N126	EM-D126	EM-M126	EM-C126
6	Alicante	LOCAL	EM-N125	EM-D125	EM-M125	EM-C125
7	Valencia	LOCAL	EM-N124	EM-D124	EM-M124	EM-C124
8	Barcelona	LOCAL	EM-N123	EM-D123	EM-M123	EM-C123
9	Gulf of Lion	LOCAL	EM-N072	EM-D072	EM-M072	EM-C072
10	France Mediterranean East	LOCAL	EM-N073	EM-D073	EM-M073	EM-C073
11	Corsica West	LOCAL	EM-N015	EM-D015	EM-M915	EM-C915
12	Monaco To La Spezia	LOCAL	EM-N051	EM-D051	EM-M951*	EM-C951*
13	Bari To Ravenna	LOCAL	EM-N061	EM-D061	EM-M961*	EM-C961*
14	Marina Di Carrara To M.Na Di Tarquinia	LOCAL	EM-N050	EM-D050	EM-M950*	EM-C950*
15	Corsica East	LOCAL	EM-N014	EM-D014	EM-M914*	EM-C914*
16	Balearic Islands	LOCAL	EM-N067	EM-D067	EM-M067	EM-C067
17	Sardinia North: Costa Smeralda	LOCAL	EM-N013	EM-D013	EM-M913*	EM-C913*
18	Sardinia South	LOCAL	EM-N012	EM-D012	EM-M912*	EM-C912*
19	Northern Tunisia	LOCAL	EM-N080	EM-D080	EM-M980	EM-C980
20	Punta Licosa to Isole Eolie	LOCAL	EM-N053	EM-D053	EM-M953*	EM-C953*

*Available also in Italian version.



ND.	7171.5	PRICE		CO	DES	
NR	TITLE	CLASS	MAX-N	4D	MAX	NT+
21	Malta	LOCAL	EM-N107	EM-D107	EM-M107	EM-C107
22	Civitavecchia to Acciaroli	LOCAL	EM-N052	EM-D052	EM-M952*	EM-C952*
23	Sicily	LOCAL	EM-N048	EM-D048	EM-M948*	EM-C948*
24	Roccella Ionica To Bari	LOCAL	EM-N060	EM-D060	EM-M960*	EM-C960*
25	Porto Garibaldi To Trieste	LOCAL	EM-N062	EM-D062	EM-M962*	EM-C962*
26	Laguna Veneta	LOCAL		EM-D088	EM-M988*	EM-C988*
27	Po Di Goro to Chioggia	LOCAL		EM-D087	EM-M987*	EM-C987*
28	Piave Vecchia to Punta Tagliamento	LOCAL		EM-D089	EM-M989*	EM-C989*
29	Koper to Pakostane	LOCAL	EM-N083	EM-D083	EM-M983*	EM-C983*
30	Sv Juraj to Ploce	LOCAL	EM-N068	EM-D068	EM-M968*	EM-C968*
31	Biograd to Shengjini	LOCAL	EM-N064	EM-D064	EM-M964*	EM-C964*
32	Budva to Valona	LOCAL	EM-N065	EM-D065	EM-M965*	EM-C965*
33	Greece West Coasts	LOCAL	EM-N084	EM-D084	EM-M084	EM-C084
34	Central Aegean Sea	LOCAL	EM-N128	EM-D128	EM-M128	EM-C128
35	South Aegean Sea	LOCAL	EM-N130	EM-D130	EM-M130	EM-C130
36	North Aegean Sea	LOCAL	EM-N129	EM-D129	EM-M129	EM-C129
37	Marmara	LOCAL	EM-N093	EM-D093	EM-M093	EM-C093
38	Western Part of Black Sea	LOCAL	EM-N120	EM-D120	EM-M120	EM-C120
39	Azov Sea And Eastern Part of Black Sea	LOCAL	EM-N121	EM-D121	EM-M121	EM-C121
40	Southern Part of Black Sea	LOCAL	EM-N122	EM-D122	EM-M122	EM-C122
41	Israel & Lebanon	LOCAL		ME-D006	ME-M006	ME-C006

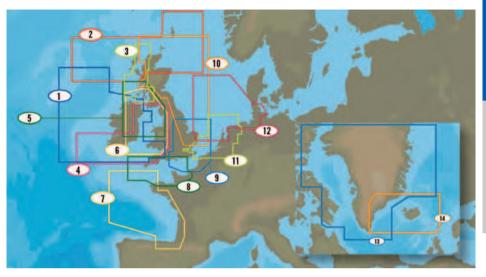
Mediterranean and Black Sea



NR	TITLE	PRICE	CODES			
NK	IIILE	CLASS	MAX-N	4D	MAX	NT+
1	Iberian Peninsula Atlantic - Acores and Medeira	WIDE				EW-C204
2	Africa Mediterranean North	WIDE				AF-C201
3	Spain Mediterranean Coasts	WIDE				EM-C100
4	France Mediterranean Coasts	WIDE				EM-C101
5	Adriatic Sea	WIDE				EM-C935*
6	Ligurian and Tyrrhenian Sea	WIDE				EM-C933*
7	Aegean Sea and Crete	WIDE				EM-C131
8	Low Tyrrhenian Sea -Tunisia - Libia	WIDE				EM-C995*
9	Greece: Ionian and Aegean Sea	WIDE				EM-C132
10	Black Sea and Marmara	WIDE				EM-C102
11	NE Africa Mediterranean and Middle East Coasts	WIDE				ME-C201
12	Caspian Sea	WIDE				ME-C005
13	Laguna Veneta	WIDE				EM-C990

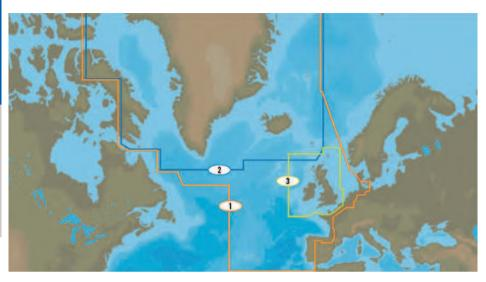
^{*}Available also in Italian version.

Atlantic European Coasts

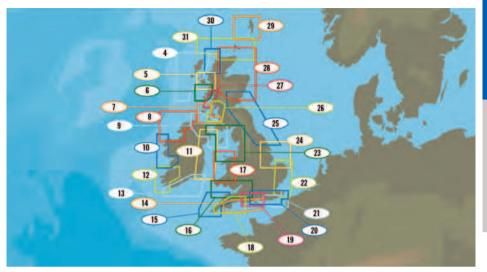


NR	TITLE	PRICE	CODES				
NK	IIILE	CLASS	MAX-N	4D	MAX	NT+	
1	Bristol Channel and Ireland	WIDE				EW-C208	
2	Shetland, Orkneys and Western Isles	WIDE				EW-C220	
3	Scotland West	WIDE				EW-C224	
4	Bristol Channel and Irish Sea	WIDE				EW-C207	
5	Lleyyn Penninsula to Firth of Lorne	WIDE				EW-C202	
6	Irish Sea	WIDE				EW-C209	
7	France Atlantic Coasts	WIDE				EW-C203	
8	Central English Channel	WIDE				EW-C201	
9	Eastern English Channel	WIDE				EW-C205	
10	Harwich to Orkney Islands	WIDE				EW-C214	
11	Netherlands and Belgium	WIDE				EN-C070	
12	ljmuiden to Esbjerg	WIDE				EN-C071	
13	Greenland Coasts	WIDE				EN-C154	
14	Iceland and Faroe Islands	WIDE				EN-C402	

Atlantic European Coasts

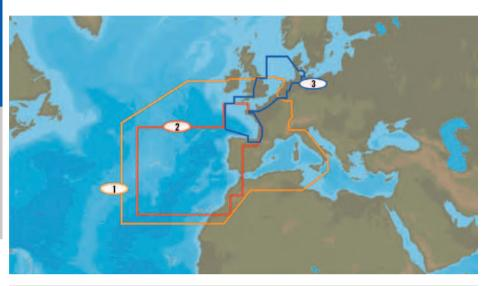


ND	7171.5	PRICE		CO	DES	
NR	TITLE	CLASS	MAX-N	4D	MAX	NT+
1	Atlantic European Coasts	MEGAWIDE			EW-M009	
2	Greenland and Iceland	WIDE	EN-N405	EN-D405	EN-M405	
3	UK, Ireland and the Channel	WIDE	EW-N226	EW-D226	EW-M226	
	in the opposite page					
4	Western Isles	LOCAL	EW-N043	EW-D043	EW-M043	EW-C043
5	Isle of Skye	LOCAL	EW-N027	EW-D027	EW-M027	EW-C027
6	Mull to Loch Nevis	LOCAL	EW-N026	EW-D026	EW-M026	EW-C026
7	Firth of Clyde To Sound of Jura	LOCAL	EW-N024	EW-D024	EW-M024	EW-C024
8	Benwee Head to Culdaff Bay	LOCAL	EW-N032	EW-D032	EW-M032	EW-C032
9	Strangford Lough to Lough Foyle	LOCAL	EW-N033	EW-D033	EW-M033	EW-C033
10	Kilkee Bay to Benwee Head	LOCAL	EW-N031	EW-D031	EW-M031	EW-C031

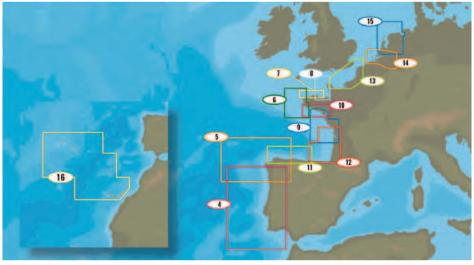


ND.	TITLE	PRICE		CO	DES	
NR	TITLE	CLASS	MAX-N	4D	MAX	NT+
11	Strangford Lough to Saltee	LOCAL	EW-N028	EW-D028	EW-M028	EW-C028
12	Mizen Head to Limerick	LOCAL	EW-N030	EW-D030	EW-M030	EW-C030
13	Waterford Harbour to Mizen Head	LOCAL	EW-N029	EW-D029	EW-M029	EW-C029
14	Dartmouth to Southampton	LOCAL	EW-N050	EW-D050	EW-M050	EW-C050
15	Falmouth to Lundy Island	LOCAL	EW-N017	EW-D017	EW-M017	EW-C017
16	Bristol to Milford Haven	LOCAL	EW-N020	EW-D020	EW-M020	EW-C020
17	Cardigan Bay	LOCAL	EW-N021	EW-D021	EW-M021	EW-C021
18	English Channel Western	LOCAL	EW-N019	EW-D019	EW-M019	EW-C019
19	English Channel Central	LOCAL	EW-N018	EW-D018	EW-M018	EW-C018
20	Lymington to Dover	LOCAL	EW-N051	EW-D051	EW-M051	EW-C051
21	English Channel Eastern	LOCAL	EW-N040	EW-D040	EW-M040	EW-C040
22	Dover Strait to Great Yarmouth	LOCAL	EW-N038	EW-D038	EW-M038	EW-C038
23	Irish Sea	LOCAL	EW-N022	EW-D022	EW-M022	EW-C022
24	Bridlington Bay to Cromer	LOCAL	EW-N037	EW-D037	EW-M037	EW-C037
25	Bridlington Bay to Montrose	LOCAL	EW-N036	EW-D036	EW-M036	EW-C036
26	Firth of Clyde	LOCAL	EW-N023	EW-D023	EW-M023	EW-C023
27	Loch Crinan to Loch Linnhe	LOCAL	EW-N025	EW-D025	EW-M025	EW-C025
28	Scotland North: East Coast	LOCAL	EW-N035	EW-D035	EW-M035	EW-C035
29	Shetland Islands	LOCAL	EW-N041	EW-D041	EW-M041	EW-C041
30	Scotland North: West Coast	LOCAL	EW-N044	EW-D044	EW-M044	EW-C044
31	Orkney Islands	LOCAL	EW-N042	EW-D042	EW-M042	EW-C042

WEST European Coasts

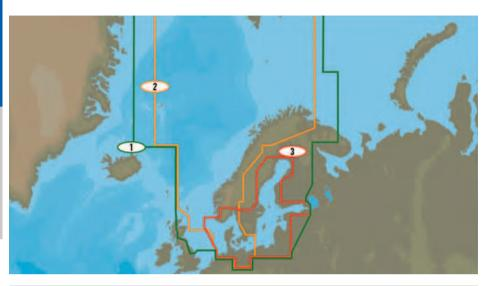


NR	TITLE	PRICE		CO	DES	
	IIILE	CLASS	MAX-N	4D	MAX	NT+
1	West European Coasts and West Med.	MEGAWIDE			EW-M010	
2	West European Coasts	WIDE	EW-N228	EW-D228	EW-M228	
3	North-West European Coasts	WIDE	EW-N227	EW-D227	EW-M227	

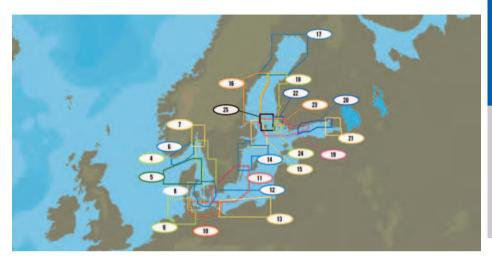


NR	TITLE	PRICE	CODES				
NK	IIILE	CLASS	MAX-N	4D	MAX	NT+	
4	Portugal Coasts	LOCAL	EW-N135	EW-D135	EW-M135	EW-C135	
4	Portugal Coasts: Fishing	LOCAL			EW-M112	EW-C112	
5	Galicia	LOCAL	EW-N146	EW-D146	EW-M146	EW-C146	
6	L'aberwrac'h to Concarneau	LOCAL	EW-N309	EW-D309	EW-M309	EW-C309	
7	Cap Frehel to L'aberwrac'h	LOCAL	EW-N308	EW-D308	EW-M308	EW-C308	
8	Cherbourg to Cap Frehel	LOCAL	EW-N307	EW-D307	EW-M307	EW-C307	
9	Belle Ile to Bordeaux	LOCAL	EW-N011	EW-D011	EW-M011	EW-C011	
10	Pointe De Trevignon to Nantes	LOCAL	EW-N310	EW-D310	EW-M310	EW-C310	
11	Gijon	LOCAL	EW-N147	EW-D147	EW-M147	EW-C147	
12	Rochefort to Santander	LOCAL	EW-N012	EW-D012	EW-M012	EW-C012	
13	Barfleur to Dunkerque	LOCAL	EW-N306	EW-D306	EW-M306	EW-C306	
14	Netherlands South: Katwijk to Oostende	LOCAL	EN-N061	EN-D061	EN-M061		
15	Netherlands North: Emden, Scheveningen	LOCAL	EN-N062	EN-D062	EN-M062		
16	Azores, Madeira, Canary Islands	LOCAL	EW-N311	EW-D311	EW-M311	EW-C311	

North and Baltic Seas



NR TITLE	TITLE	PRICE	CODES				
	CLASS	MAX-N	4D	MAX	NT+		
1	North and Baltic Seas	MEGAWIDE			EN-M019		
2	North Sea and Denmark	WIDE	EN-N300	EN-D300	EN-M300		
3	Baltic Sea and Denmark	WIDE	EN-N299	EN-D299	EN-M299		



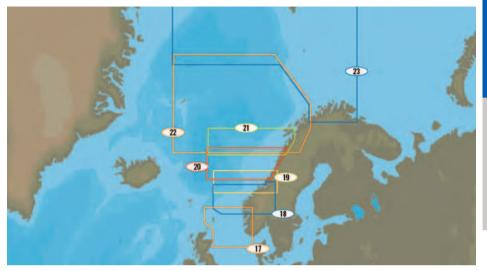
NR	TITLE	PRICE CLASS	CODES			
NK			MAX-N	4D	MAX	NT+
4	Hoganas to Fredrikstad	LOCAL	EN-N271	EN-D271	EN-M271	EN-C271
5	Vedersoe to Aarhus	LOCAL	EN-N274	EN-D274	EN-M274	EN-C274
6	Larvik to Mandal	LOCAL	EN-N585	EN-D585	EN-M585	EN-C585
7	Oslofjorden	LOCAL	EN-N584	EN-D584	EN-M584	EN-C584
8	Fyn Island	LOCAL	EN-N125	EN-D125	EN-M125	EN-C125
9	Eemshaven to Sylt	LOCAL	EN-N162	EN-D162	EN-M162	EN-C162
10	Flensburg to Ruegen	LOCAL	EN-N163	EN-D163	EN-M163	EN-C163
11	Figeholm to Malmo	LOCAL	EN-N270	EN-D270	EN-M270	EN-C270
12	Kullen to Malmoe and Sjealland	LOCAL	EN-N109	EN-D109	EN-M109	EN-C109
13	Polish Coasts	LOCAL	EN-N803	EN-D803	EN-M803	EN-C803
14	Sodertalje to Oskarshamn	LOCAL	EN-N269	EN-D269	EN-M269	EN-C269
15	Bjornn to Valsviken	LOCAL	EN-N267	EN-D267	EN-M267	EN-C267
16	Oerskaer to Hoernefors	LOCAL	EN-N341	EN-D341	EN-M341	EN-C341
17	Hoernefors to torsoen	LOCAL	EN-N340	EN-D340	EN-M340	EN-C340
18	Torsoen to Kluppiniemi	LOCAL	EN-N342	EN-D342	EN-M342	EN-C342
19	Gulf of Finland, West	LOCAL	EN-N309	EN-D309	EN-M309	
20	Gulf of Finland, Central	LOCAL	EN-N310	EN-D310	EN-M310	
21	Gulf of Finland, East	LOCAL	EN-N609	EN-D609	EN-M609	
22	Turku - Putsaari	LOCAL				EN-C306
23	Turku Area	LOCAL				EN-C318
24	Sorpo - Hellsoe	LOCAL				EN-C304
25	Aaland	LOCAL				EN-C308

North and Baltic Seas



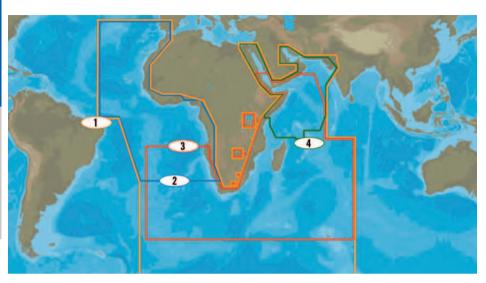
NR	TITLE	PRICE CLASS	CODES				
NK			MAX-N	4D	MAX	NT+	
1	Ijmuiden to Esbjerg	WIDE				EN-C071	
2	Denmark	WIDE				EN-C124	
3	Skagerrak, Goetheborg to Egersund	WIDE				EN-C565	
4	Western Sweden	WIDE				EN-C253	
5	Norrkoeping to Gaevle	WIDE				EN-C257	
6	Gulf of Bothnia	WIDE				EN-C259	
7	Vaasa to Turku	WIDE				EN-C343	
8	Aaland Passages	WIDE				EN-C260	
9	Tallinn to Jurmo Island to Helsinki	WIDE				EN-C349	
10	Gulf of Finland	WIDE				EN-C325	
11	Aaland to Kymi	WIDE				EN-C344	
12	Pavilosta to Tallinn	WIDE				EN-C348	
13	SW Estonia, Latvia, Lithuania, Poland	WIDE				EN-C706	
14	South Eastern Sweden	WIDE				EN-C255	
15	Eastern Denmark	WIDE				EN-C160	

Norway

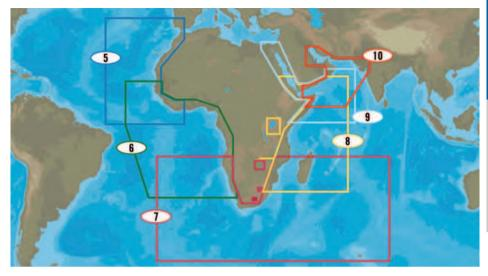


NR	TITLE	PRICE CLASS	CODES				
			MAX-N	4D	MAX	NT+	
17	Mandal to Foerde	WIDE				EN-C566	
18	Sognefjorden to Trondheimsfjorden	WIDE				EN-C578	
19	Trondheimsfjorden to Tosenfjorden	WIDE				EN-C579	
20	Osen to Bodoe	WIDE				EN-C581	
21	Bjaeragen to Salangen	WIDE				EN-C580	
22	Vestifjorden to Nordreisa Fjord	WIDE				EN-C582	
23	Nordreisa Fjord to Kirkenes and Svalbard	WIDE				EN-C583	

Red Sea, Arab Gulf and Africa

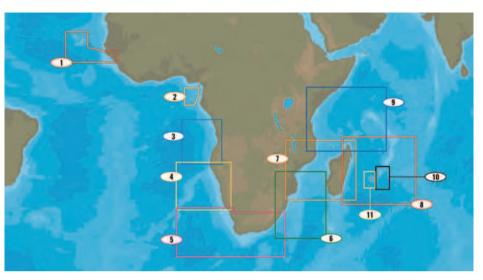


NR	TITLE	PRICE CLASS	CODES			
			MAX-N	4D	MAX	NT+
1	Red Sea, Arab Gulf and Africa	MEGAWIDE			AF-M005	
2	North - West Africa	WIDE	AF-N210	AF-D210	AF-M210	
3	South - East Africa	WIDE	AF-N209	AF-D209	AF-M209	
4	Red Sea to the Gulf and Seychelles Islands	WIDE	ME-N204	ME-D204	ME-M204	



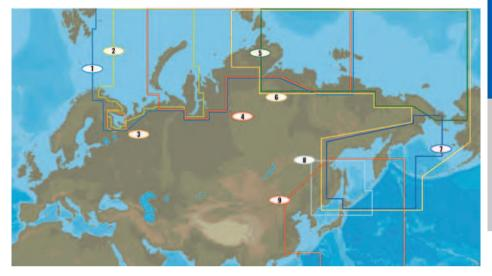
NR	TITLE	PRICE CLASS	CODES			
			MAX-N	4D	MAX	NT+
5	West Africa Azores, Canary Cape Verde	WIDE				AF-C202
6	Western Africa: Central	WIDE				AF-C203
7	Southern Africa	WIDE				AF-C204
8	Eastern Africa	WIDE				AF-C205
9	Red Sea to Arabian Sea	WIDE				ME-C202
10	The Gulf to Gulf of Aden	WIDE				ME-C205

Red Sea, Arab Gulf and Africa



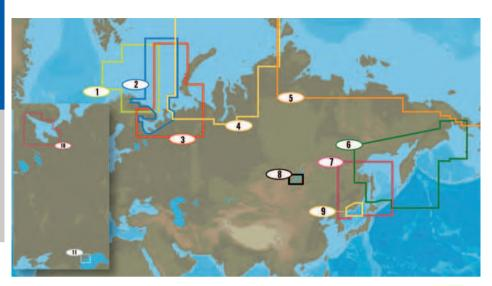
NR	TITLE	PRICE CLASS	CODES				
NK			MAX-N	4D	MAX	NT+	
1	Capo Verde & Guinea Bissau	LOCAL		AF-D214	AF-M214		
2	Sao Tome & Principe Islands	LOCAL		AF-D213	AF-M213		
3	Angola Coast	LOCAL		AF-D211	AF-M211		
4	Bosluisbaai to Alexander Bay	LOCAL	AF-N215	AF-D215	AF-M215		
5	Diggings to Durban	LOCAL	AF-N216	AF-D216	AF-M216		
6	Port Shepstone to Beira	LOCAL	AF-N217	AF-D217	AF-M217		
7	Mozambique Channel and Madagascar	LOCAL	AF-N218	AF-D218	AF-M218		
8	Mauritius and Reunion Islands	LOCAL	AF-N219	AF-D219	AF-M219		
9	Pemba to Mogadishu	LOCAL	AF-N220	AF-D220	AF-M220		
10	Mauritius Island	LOCAL				AF-C207	
11	Reunion Island	LOCAL				AF-C208	

Russian Federation Coasts



NR	TITLE	PRICE	CODES				
NK	IIILE	CLASS	MAX-N	4D	MAX	NT+	
1	Russian Federation - Northwest	MEGAWIDE			RS-M001		
2	Russian Federation - Northwest	WIDE	RS-N202	RS-D202	RS-M202		
3	White Sea - West and Channel	WIDE	RS-N233	RS-D233	RS-M233	RS-C233	
4	Russian Federation - North Central	WIDE	RS-N203	RS-D203	RS-M203		
5	Russian Federation - Northeast	WIDE	RS-N204	RS-D204	RS-M204		
6	Russian Federation - Northeast	MEGAWIDE			RS-M002		
7	Kamchatka Peninsula and Kuril Islands	WIDE	AN-N013	AN-D013	AN-M013	AN-C013	
8	Hokkaido And Sakhalin Islands	WIDE	RS-N207	RS-D207	RS-M207		
9	East China Sea to Kamchatka	WIDE	AN-N001	AN-D001	AN-M001		

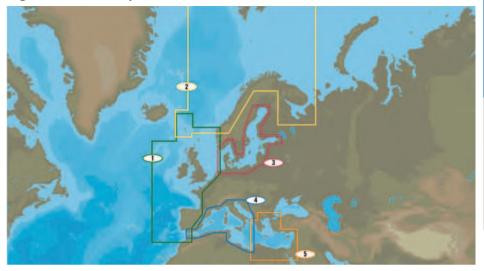
Russian Federation Coasts



NR	TITLE	PRICE		CODES		
NK	IIILE	CLASS		4D	MAX	NT+
1	Barents Sea West Fishing	WIDE				RS-C208
2	White Sea - Barents Sea West	WIDE				RS-C202
3	White Sea - Barents Sea East Fishing	WIDE				RS-C209
4	Russian Federation North Central	WIDE				RS-C203
5	Russian Federation Northeast	WIDE				RS-C204
6	Kamchatka Peninsula and Kuril Islands	WIDE	AN-N013	AN-D013	AN-M013	AN-C013
7	Hokkaido and Sakhalin Islands	WIDE				RS-C207
8	Lake Baykal South	LOCAL	RS-N236	RS-D236	RS-M236	RS-C236
9	Kyonsong Man to Samarga	LOCAL	AN-N009	AN-D009	AN-M009	AN-C009
10	Archangel'sk - Kandalaksha	LOCAL	RS-N221	RS-D221	RS-M221	RS-C221
11	Volga Delta	LOCAL	RS-N218	RS-D218	RS-M218	RS-C218

Mediterranean Sea

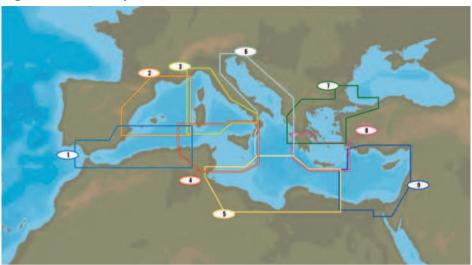
High-Resolution Bathy Charts



NR	TITLE	PRICE CLASS	CODES				
	IIILE		MAX-N	4D	MAX	NT+	
1	Western Europe Bathy	WIDE			EW-M332		
2	North Atlantic and Barents Sea Bathy	WIDE			EN-M353		
3	Northern Europe Bathy	WIDE			EN-M352		
4	West Mediterranean Coasts Bathy	WIDE			EM-M203		
5	East Mediterranean Coasts Bathy	WIDE			EM-M201		

Mediterranean Sea

High-Resolution Bathy Charts



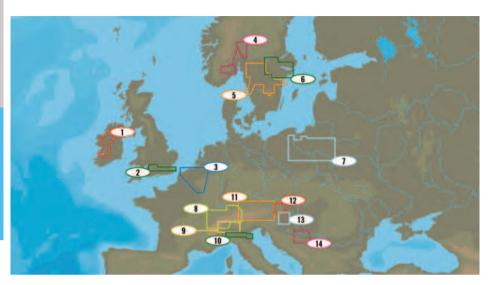
NR	TITLE	PRICE	CODES				
NK	IIILE	CLASS	MAX-N	4D	MAX	NT+	
1	Southwest Mediterranean Bathy	WIDE				EM-C204	
2	Northwest Mediterranean Bathy	WIDE				EM-C203	
3	North Tyrrhenian Sea Bathy	WIDE				EM-C201	
4	South Tyrrhenian Sea Bathy	WIDE				EM-C202	
5	Central Mediterranean Bathy	WIDE				EM-C205	
6	Adriatic Sea Bathy	WIDE				EM-C200	
7	North Aegean Sea Bathy	WIDE				EM-C206	
8	South Aegean Sea Bathy	WIDE				EM-C207	
9	East Mediterranean Bathy	WIDE				EM-C208	

West Europe



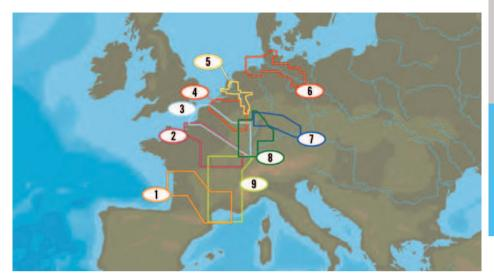
NR	TITLE	PRICE	CODES				
NK	TITLE	CLASS	MAX-N	4D	MAX	NT+	
1	European Inland Waters	MEGAWIDE			EN-M018		
2	France Inland	WIDE	EW-N225	EW-D225	EW-M225		
3	Belgium Inland and River Rhein	WIDE	EN-N076	EN-D076	EN-M076		
4	Scandinavia Inland Waters	WIDE	EN-N590	EN-D590	EN-M590		
5	Finland Lakes	WIDE	EN-N326	EN-D326	EN-M326		
6	Germany Inland	WIDE	EN-N080	EN-D080	EN-M080		
7	Central European Lakes	WIDE	EN-N068	EN-D068	EN-M068	EN-C068	
8	Dniepr River	WIDE	EN-N084	EN-D084	EN-M084	EN-C084	
9	Danube: Krems to Black Sea	WIDE	EN-N082	EN-D082	EN-M082	EN-C082	
10	Volgo - Don andAzov Sea	WIDE	RS-N235	RS-D235	RS-M235	RS-C235	

West Europe



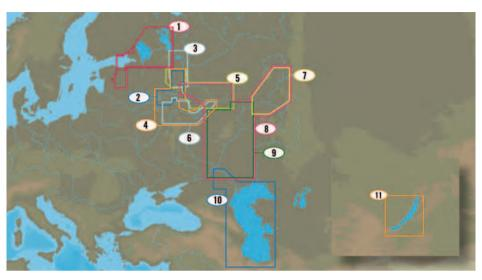
NR	TITLE	PRICE		CODES			
NK	TITLE	CLASS	MAX-N	4D	MAX	NT+	
1	River Shannon	LOCAL	EW-N143	EW-D143	EW-M143	EW-C143	
2	Thames and Medway	LOCAL	EW-N039	EW-D039	EW-M039	EW-C039	
3	Belgium Inland: Yerseke to Nieuwpoort	LOCAL	EN-N060	EN-D060	EN-M060	EN-C060	
4	Norwegian Inland Waters	LOCAL	EN-N586	EN-D586	EN-M586	EN-C586	
5	Slatbacken to Goteborg	LOCAL	EN-N272	EN-D272	EN-M272	EN-C272	
6	Stockholm to Orebro	LOCAL	EN-N268	EN-D268	EN-M268	EN-C268	
7	Polish Inland Waters	LOCAL	EN-N802	EN-D802	EN-M802	EN-C802	
8	Swiss and Constance Lakes	LOCAL	EN-N067	EN-D067	EN-M067	EN-C067	
9	Italian Lakes	LOCAL	EM-N040	EM-D040	EM-M940*	EM-C940*	
10	Po River	LOCAL	EM-N016	EM-D016	EM-M916*	EM-C916*	
11	Austrian Lakes	LOCAL	EN-N081	EN-D081	EN-M081	EN-C081	
12	Neusiedler See	LOCAL	EN-N075	EN-D075	EN-M075	EN-C075	
13	Balaton Lake	LOCAL	EN-N077	EN-D077	EN-M077	EN-C077	
14	Danube: Croatia, Serbia	LOCAL	EN-N085	EN-D085	EN-M085	EN-C085	

West Europe



NR	TITLE	PRICE CLASS	CODES				
NK	IIILE		MAX-N	4D	MAX	NT+	
1	Canal Du Midi	WIDE				EM-C108	
2	La Seine: Le Havre to Dijon	WIDE				EW-C223	
3	France Rivers: North	WIDE				EW-C222	
4	Belgium Inland Water	WIDE				EN-C079	
5	River Rhein: Rotterdam To Koblenz	WIDE				EN-C090	
6	North Germany	WIDE				EN-C176	
7	Koblenz to Regensburg	WIDE				EN-C091	
8	River Rhein: Koblenz to Basel	WIDE				EN-C092	
9	Le Rhone: Marseille to Dijon	WIDE				EW-C221	

East Europe



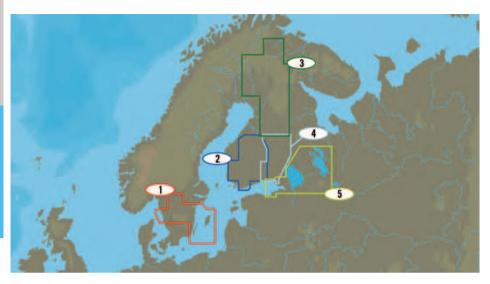
NR	TITLE	PRICE	CODES				
NK	TITLE	CLASS	MAX-N	4D	MAX	NT+	
1	Russian Lakes	WIDE	EN-N604	EN-D604	EN-M604	EN-C604	
2	Tver- Rybinsk	WIDE	RS-N212	RS-D212	RS-M212	RS-C212	
3	Volgo Baltic Channel	WIDE	EN-N608	EN-D608	EN-M608	EN-C608	
4	Moskva - Oka	MEGAWIDE			RS-M219		
5	Rybinsk - Cheboksary	WIDE	RS-N214	RS-D214	RS-M214	RS-C214	
6	Moskow Channel and Oka River	WIDE	RS-N220	RS-D220	RS-M220	RS-C220	
7	Kama River	WIDE	RS-N216	RS-D216	RS-M216	RS-C216	
8	Volga: Rybink-Volgograd and Kama	MEGAWIDE			RS-M237		
9	Volga: Cheboksary - Volgograd	WIDE	RS-N210	RS-D210	RS-M210	RS-C210	
10	Volga: Volgograd - Astrachan	WIDE	RS-N215	RS-D215	RS-M215	RS-C215	
11	Ozero Baykal	WIDE	RS-N217	RS-D217	RS-M217	RS-C217	

East Europe



MD	7171.5	PRICE					
NR	TITLE	CLASS	MAX-N	4D	MAX	NT+	
1	Pechenga - Lumbovskiy Gulf	LOCAL	EN-N630	EN-D630	EN-M630	EN-C630	
2	White Sea Channel	LOCAL	RS-N232	RS-D232	RS-M232	RS-C232	
3	Onezhskoe Lake	LOCAL	EN-N611	EN-D611	EN-M611	EN-C611	
4	Lake Ladoga	LOCAL	EN-N610	EN-D610	EN-M610	EN-C610	
5	Neva	LOCAL	EN-N606	EN-D606	EN-M606	EN-C606	
6	Chudskoye - Pskovskoe (Peipus - Pskov) Lakes	LOCAL	EN-N607	EN-D607	EN-M607	EN-C607	
7	Svir	LOCAL	EN-N605	EN-D605	EN-M605	EN-C605	
8	Tver - Dubna	LOCAL	RS-N224	RS-D224	RS-M224	RS-C224	
9	Rybinsk Reservoir	LOCAL	RS-N211	RS-D211	RS-M211	RS-C211	
10	Moscow Reservoires	LOCAL	RS-N225	RS-D225	RS-M225	RS-C225	
11	Moscow - Kolomna - Kaluga	LOCAL	RS-N230	RS-D230	RS-M230	RS-C230	
12	Rybinsk - Gorodets	LOCAL	RS-N226	RS-D226	RS-M226	RS-C226	
13	Oka Lower	LOCAL	RS-N231	RS-D231	RS-M231	RS-C231	
14	Nizhniy Novgorod - Cheboksary	LOCAL	RS-N227	RS-D227	RS-M227	RS-C227	
15	Balakovo - Volgograd	LOCAL	RS-N223	RS-D223	RS-M223	RS-C223	
16	Cheboksary - Balakovo	LOCAL	RS-N222	RS-D222	RS-M222	RS-C222	
17	Kama Lower	LOCAL	RS-N229	RS-D229	RS-M229	RS-C229	
18	Kama Upper	LOCAL	RS-N228	RS-D228	RS-M228	RS-C228	
19	Volgo - Don Channel	LOCAL	RS-N234	RS-D234	RS-M234	RS-C234	
20	Lake Baykal South	LOCAL	RS-N236	RS-D236	RS-M236	RS-C236	

North Europe



NR	TITLE	PRICE CLASS	CODES				
NK	IIILE		MAX-N	4D	MAX	NT+	
1	Inland Sweden	WIDE				EN-C256	
2	Finland Lakes: Southwest	WIDE				EN-C346	
3	Finland Lakes: North	WIDE				EN-C339	
4	Finland Lakes: Southeast	WIDE				EN-C347	
5	Russian Lakes	WIDE	EN-N604	EN-D604	EN-M604	EN-C604	





Italy, Spain, Portugal, France, Luxemburg, Croatia, Slovenia, Turkey, Holland, Belgium, Greece, Cyprus, Israel, Africa

Tel: +39 0585 794 800

Email: EU-customersupport@jeppesen.com

UK & Ireland

Tel: +44 1293 842603

Email: EU-customersupport@jeppesen.com

Germany, Austria, Switzerland

Tel: +49 6102 508430

Email: EU-customersupport@jeppesen.com

Poland

Tel: +48 58 760 6111

Email: EU-customersupport@jeppesen.com

Norway, Denmark, Iceland, Greenland

Tel: +47 51 46 47 99

Email: EU-customersupport@jeppesen.com

Sweden, Finland

Tel: +46 31 719 34 55

Email: EU-customersupport@jeppesen.com

Russia

Tel: +7 812 327 9894

Email: RU-lightmarine@jeppesen.com

Asia and Australia

Tel: +61 2 98 08 6200

Email: apac-customersupport@ieppesen.com

The Americas and Caribbean

Toll free: +1 800.424.2627

Tel: +1 508.477.8010

Email: US-customersupport@jeppesen.com

Photos at the pages 2, 9, 16, 18, 47 by: Riccardo Saottini Photos at the pages 1, 4, 6, 10, 14, 17, 19, 20 by: Giuseppe Moretti



Leading manufacturers choose C-MAP by Jeppesen

































































Check our website for additional compatible brands and models.











jeppesen.com/lightmarine