
## Wide 4.3" Color GPS/Combo/Fishfinder

Compact and a simple-to-use menu structure satisfies your sail!







Wide 4.3" High resolution TFT LCD !!

Function by using icon for menu!!



- Save a chart image on internal memory (128M)
- · Save internal data on SD card
- View and print saved data on SD card



· Adjustable bracket can be attached or detached easily



N430/NF430/F430

### Wide 4.3" Color GPS/Combo/Fishfinder

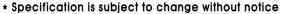
#### Features

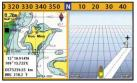
- Wide 4.3" High resolution TFT LCD
- Fast screen response by high performance CPU
- 10 steps adjustable LED backlight
- Multiple languages available including English, Chinese, Russian, Thai, Malay etc.
- 128MB internal memory and built-in standard Samyung chart
- DGPS(WAAS, MSAS, EGNOS)

- User-friendly operation type by using icon for each menu
- NMEA 0183 interface (AIS, NAVTEX, DSC etc.)
- 2 split screens (Chart, Data, Highway etc.)
- Suitable for small fishing boat
- Using single frequency (200Khz) for detection of small and individual fish
- Easy to use by auto gain



Spec. Model	N430	NF430	F430
Size	127.5 mm(H) x 183 mm(W) x 91.5 mm(D)		
Display	Wide 4.3", TFT color, 480 x 272 pixels		
Supply voltage	10 to 36 V DC		
Supply current	13.8 V, 0.13A min-no backlighting. 0.24A max-full backlighting.		
Operating temp.	-10°C ~ 50°C		
Alarms	Arrival radius, anchor, XTE, danger, too shallow, too deep, fish, temperature, temperature rate, low battery, low fuel(optional), loss of DGPS fix, radar guard zone, dangerous AIS vessels.		
Chart/User card	C-MAP <sup>TM</sup> SD Card (NT-MAX, NT+ or NT) / SD Card   -		
Waypoints	10,000 waypoints (Event Mark: 48, Mark Color: 16)		
Routes	100 Routes, with up to 100 points each -		
Tracks	By time or distance, 10 track of 15,000 points -		
Chart datums	216 Chart datums (see next page) -		-
Chart scale	0.2 ~ 500 nm		-
Interface	NMEA 0183		-
Frequency	-	200KHz	
Output	-	300W	
Depth Range	-	Min: 0m~3m, Max: 0m~300m	
Color Display	-	16 colors	
Brightness	-	10-step	
Screen Moving Speed	-	super fast, fast, medium, low, stop	
Battery Voltage Display	-	Voltage number dispaly	
AUTO GAIN Adjustment	-	OFF/ON	
A-Mode Display	-	OFF/ON	
Demo Dispaly	-	OFF/ON	
Weak Color Removal	-	0%~75%	






- AIS information on chart plotter by connecting to compatible AIS receiver (NMEA0183)
- Two split screen presentation available
- Display multiple functions on split screen



- Choose a page / function by using icon for menu
- Various icons

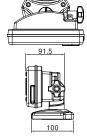




- High output power 200W built—in RMS enable to distinguish a seabed up to 300m
- · Single frequency(200kHz) transducer
- · Zoom, Bottom lock, Full screen zoom, Bottom, 200KHz, A-Scope

#### Dimensions







1Unit

1Unit

1Unit

1Set

#### Component Main unit

- GPS Antenna(N430/NF430)
- Transducer(NF430/F430)
- · Installatioin materials, Spare parts, Manual

#### Option

Power Supply • SD Card

# SAMYUNG ENC

www.samyungenc.com

